

### 2008 NATIONAL CONGRESS OF THE AUSTRALIAN COUNCIL FOR NEW URBANISM



# ACNU08 Brisbane Planning Challenges for Rail Transit In Established Low Density Settlement, and for New Corridors Peter Martinovich **Director Rail Infrastructure Planning** Public Transport Authority of Western Australia and Chip Kaufman, ESD, Melbourne





# Contents of this Presentation

Perth Public Transport Context and Built Responses

Tension between Current Built Responses and TOD Expectations

Northwest Corridor

Southwest Corridor - Current Dilemmas and Future Possibilities





#### Project Scope

#### New MetroRail

93 new Railcars

Nowergup Car Depot

4km NSR extension

Two NSR stations

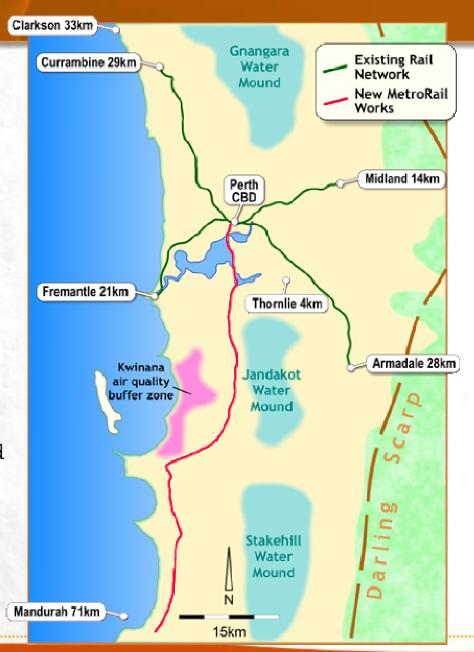
New Thornlie Station

Bored tunnels under Perth

Two underground City Stations

71km SSR extension

Nine SSR Stations




Virtually doubles the system

Cost \$1.663B

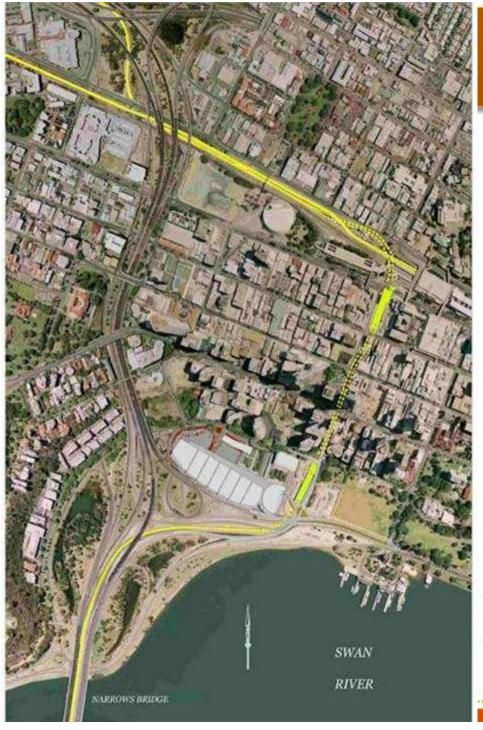


#### Southern Suburbs Railway - Kwinana Freeway





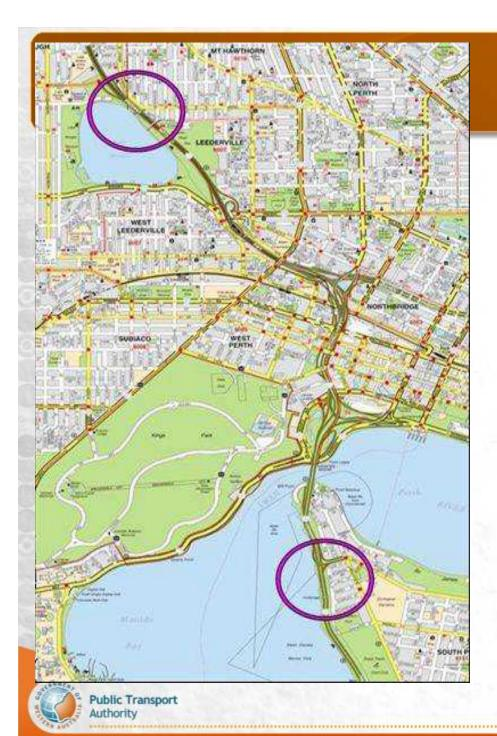




Perth CBD Underground Railway







#### Freeway Constraints

- Major north south artery is the Mitchell Kwinana Freeway system
- Limited to 3 lanes in each direction
- Already choke points
- Future viability dependent on public transport effectiveness



## Application of Mass Transit Rail to Perth

A traditional mass transit railway achieves its "mass" through penetration of high urban densities.


In low urban densities the "masses" must be brought, or come to the railway in their own way.

## The following provisions have been made in Perth

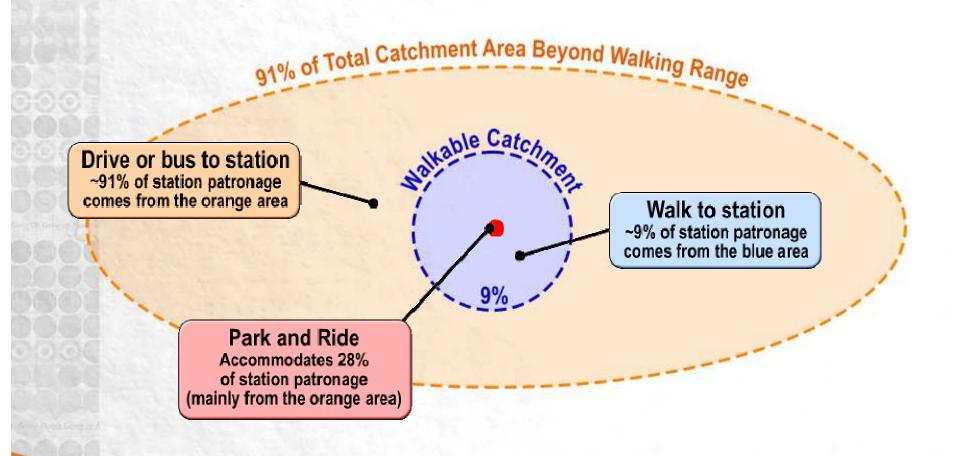
- Strategically located stations at wider intervals than older systems
- Well designed, large stations with good bus & car / rail interchanges
- Frequent services
- Provide high standard rolling stock







## Typical Rapid Transit Station Catchment Yield Warwick Station







#### Warwick Station Actual vs Predicted Modal Access

	Park ' Ride	Car Drop Off	Bus	Other	Total
Actual	27%	23%	38%	12%	Say 4,500
Predicte	30%		66%	4%	







NSR Lessons Applied to th Cockburn Central Concept

#### Cockburn Central

- Station positioned adjacent to future Town Centre, not shopping complex
- Transfer Penalty argument rejected
- Bus deck over platform rejected as it would isolate commuters
- Bus interchange integrated with the Town Centre
- Car set down integrated with Town Centre
- Car Parking
  Allocated within Town

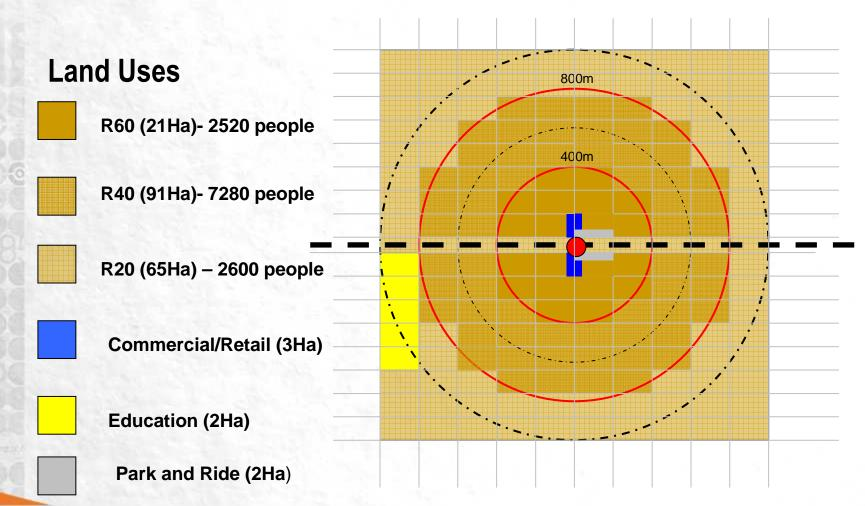


#### TOD - NSR - Clarksor





## Optimising TOD in a Greenfield Station Site







# Optimising TOD in a Greenfield Site Potential Concept for Early Station Implementation

	Park 'Ride	Car Drop off	Bus	Walk/Cycle	Total
Stage One	560	470	770	100	1900
Stage Two	560	470	770	800	2600





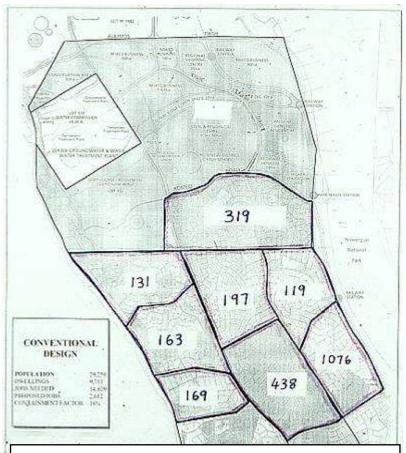


Indicative Design by ESD and Taylor Burrell Barnett

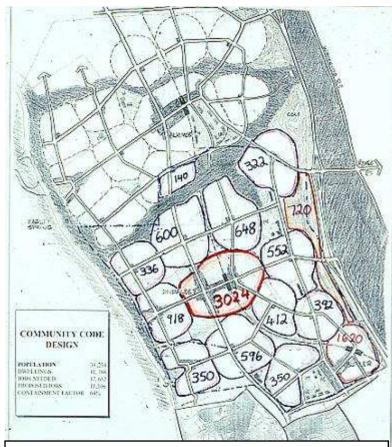




### **Jindalee - Comparing Employment**



Conventional Design	
<b>Population</b>	29,259
Dwellings	9,753
Jobs Needed	14,629
Proposed Jobs	2,612
Containment Factor	18%



Liveable Neighbourhoods Design				
Population	30,234			
Dwellings	11,768			
Jobs Needed	17,652			
Proposed Jobs	11,306			
Containment Factor	64%			

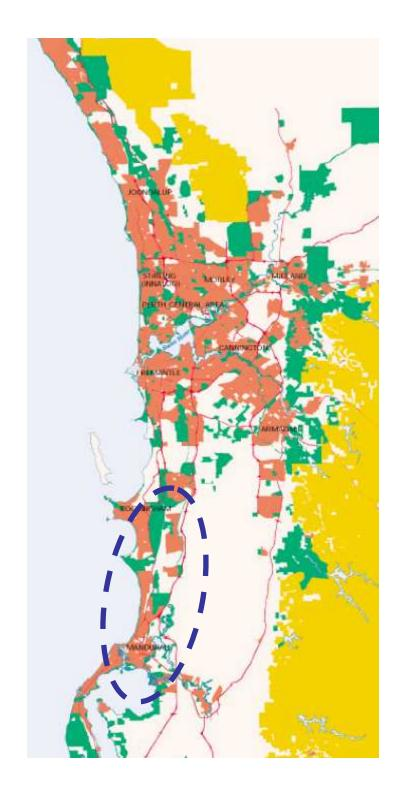


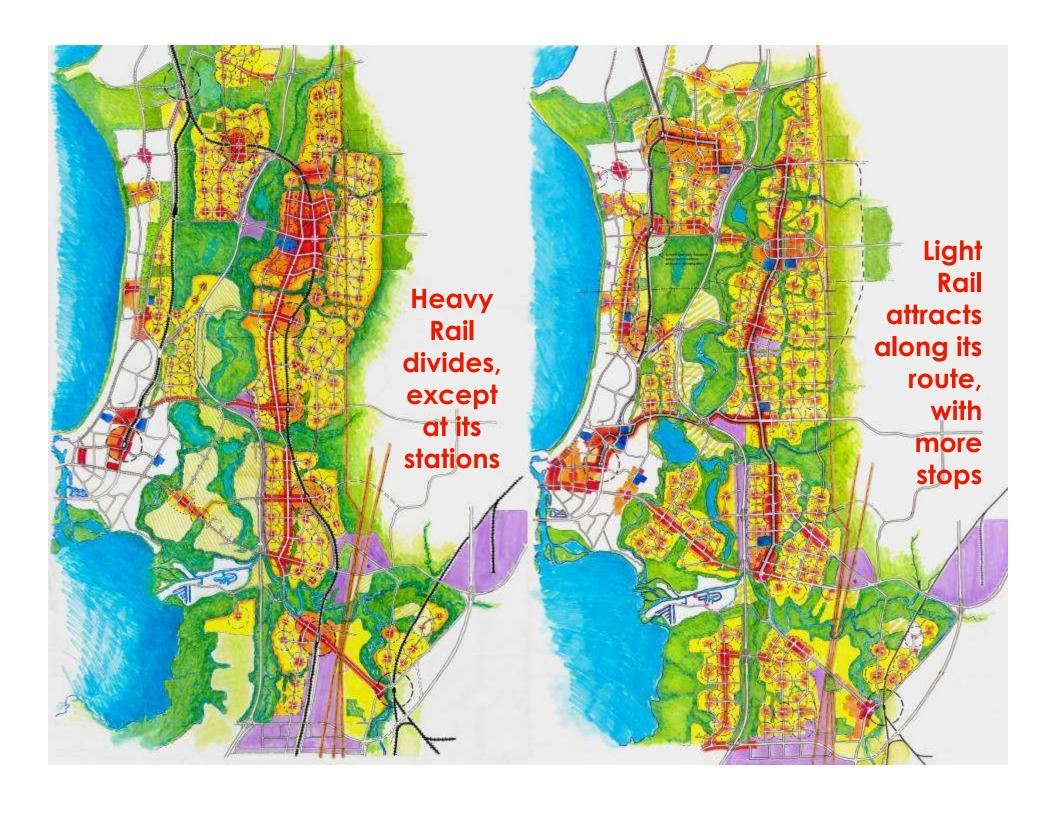
But no rail yet to Brighton, and now too low density and not enough jobs, so no station

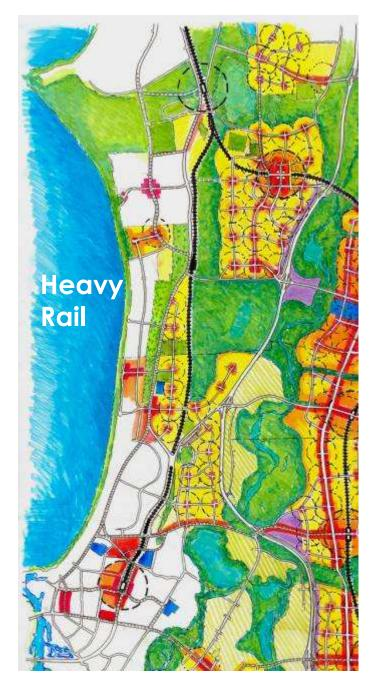


# Perth's Southwest Growth Corridor

Note: the Western Australian Planning Commission (WAPC) <u>has not take a position</u> on the design or funding of this project, whose plans ESD and Taylor Burrell Barnett designed in 2007. Significant environmental site analyses have yet to be completed, which will inform the feasibility of the plans for this growth corridor for about half a million people.

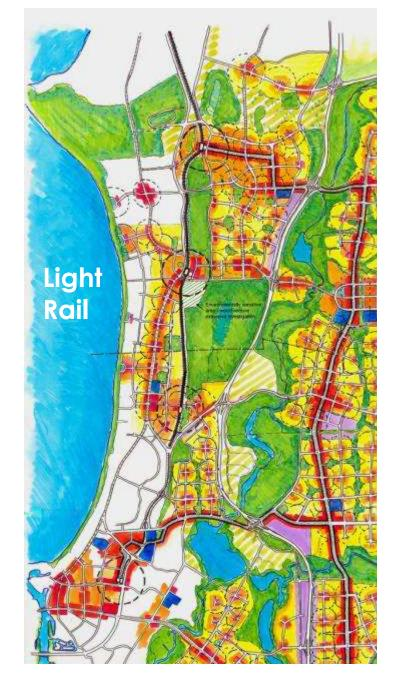






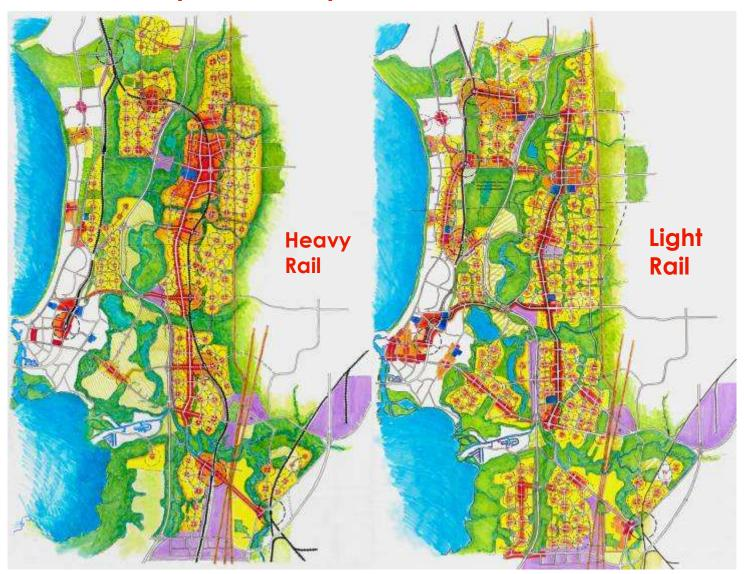
How can we reconcile local habitat preservation, in conflict with TOD catchments for the new Perth to Mandurah Railway?

Which is more important: preservation this very important local habitat, or possible habitat extinction later, due to Climate Change and sea level rises?



Note: the Western Australian Planning Commission <u>has not take a position</u> on this project

# Is this a new inland TOD corridor for 300,000 people? Which public transport mode will work better?



How do we ensure sufficient performance from this urban structure?

#### How do we ensure sufficient performance from this urban structure?



## Draft Policy Framework

Minimum resident/worker densities per township

Strong links to regional centres for jobs and services there

Delivery of public transport infrastructure concurrent with development

Priority for TOD over local habitat

## Conclusions

Dilemma of funding Perth to Mandurah Railway, or Northwest Corridor Railway (but not \$\$ for both)

Park & Rides are important, when cornered in low density.

Risks across Australia of a disconnect between public transport infrastructure planning, its funding, its timing, and regulation to ensure sufficient resident/worker densities and urban structure.



### 2008 NATIONAL CONGRESS OF THE AUSTRALIAN COUNCIL FOR NEW URBANISM

